

# 488.73 ACRES OF WOLF CREEK – KASSEL – CLAYTON TOWNSHIP HUTCHINSON COUNTY LAND OFFERED IN 5-TRACTS POWERFUL TILLABLE LAND – PASTURE – RECREATIONAL LAND

After the passing of our mother Arlene Bertsch, our family has decided to offer the following land at public auction located in the Wieman Auction Facility located 1-mile south and ½ mile west of Marion, SD on Hwy. 44 on:

# FRIDAY FEBRUARY 23<sup>RD</sup> 2024 10:30 A.M.

It is our privilege to offer this unique property that truly offers something for almost any type of land buyer. From quality tillable land, building site with a secluded park-like setting, plus 190 acres of rolling pasture. This auction awards buyers the opportunity to purchase a piece of South Dakota hunting heaven all located in tightly held townships of Hutchinson County. Words cannot describe the look and feel this property gives you. Check out the drone video footage or better yet make an appointment to see it in person. No Disappointments!!

# TRACT ONE: 79 ACRES ALL TILLABLE

**LEGAL**: Bertsch Tract 1 in the NW ¼ of Section 33, 99-57 Hutchinson County, South Dakota.

**LOCATION:** From C&B Operations (JD Store) in Freeman go 8-miles west on 278<sup>th</sup> St/Colony Road follow curve south for ¼ mile east side of the road

- 78.93 acres tillable with the balance in road right of ways.
- Soil rating of 86.4 with Clarno-Bonilla loam (88) covering 86% of the property.
- New buyer able to farm or lease out for 2024 crop year. If sold separate property to be surveyed and platted. Driveway to the south is out goes with building site.
- Fall fertilizer of \$68/acre was applied and stalks were disked ready to plant in spring.

## TRACT TWO: 92 ACRES ALL TILLABLE

**LEGAL**: Bertsch Tract 2 in the SW  $\frac{1}{4}$  of Section 33, 99-57 and in the NW  $\frac{1}{4}$  of Section 4, 98-57 Hutchinson County, South Dakota.

**LOCATION:** Directly south of Tract 1

- 90.05 acres tillable with balance in road right of ways. Bordered to west by 430<sup>th</sup> Ave.
- Soil rating of 85.3 with Clarno-Bonilla loam (88) covering 92% of the property.
- East boundary stairsteps along the pasture and this tract is located in two different townships. Driveway on the north side divides Tract 1 & 2 and goes with the building site
- New Buyer able to farm or lease out for 2024 crop year.

#### TRACT THREE: 193 ACRES PASTURE WITH IMPROVEMENTS

**LEGAL:** Bertsch Tract 3 in the SW ¼ of Section 33, 99-57 and the NW ¼ of Section 4, 98-57 Hutchinson County, South Dakota. Commonly known as 42999 Colony Road Freeman, SD

- 190-acres in pasture including deeded driveway with access to Colony Road/430<sup>th</sup> Ave to the west. Large established tree grove provides secluded setting.
- Pasture has useable 4-barb fences. Pasture has flowing creek along with working well and B-Y Rural water.

- Soil rating of 33.9. Predominant soil Betts-Ethan loams 15-40% slopes.
- Improvements include a home built in 1878 with 1056 sq ft on the main floor, 3-bedroom, 1-bath, updated roof and siding, 20 X 40 Basement barn built in 1890,
   Harvestor 20 X 90 silo with belt feeder, 20 X 22 Milk Parlor with 20 X 32 free stall barn, 16 X 24 wood granary, and a detached single stall garage
- Large grazing unit that offers world class deer and turkey hunting. Watch the video or see for yourself. Could be developed for a new home site, cow or deer camp. Come out to view in person and let your mind dream!
- Pasture was sprayed by helicopter in fall of 2023. Limited cedar trees, proper stocking rates have been maintained, very little weed pressure, turn key grazing unit!

## TRACT FOUR: 364-ACRES COMBINATION OF TRACTS 1-3

**LEGAL**: S  $\frac{1}{2}$  of the NW  $\frac{1}{4}$  and the SW  $\frac{1}{4}$  of Section 33, 99-57 and the N  $\frac{1}{2}$  of the NW  $\frac{1}{4}$  and the SW  $\frac{1}{4}$  of the NW  $\frac{1}{4}$  in Section 4, 98-57 all in Hutchinson County, South Dakota.

- If sold as one unit no surveys will be filed and buyer will settle on taxable acres.
- 169-acres tillable, 190-acres in pasture, balance in building site, tree grove, driveway and road right of ways.
- Annual taxes are \$6,486.14. Buyer to receive full possession upon closing.
- Will be sold in whichever manner realizes the most dollars to the seller.

# **TRACT FIVE: 127.18 ACRES**

**LEGAL:** NE ¼ of the NW ¼ and Government Lots 1 & 2 all in Section 30, 100-58 Hutchinson County, South Dakota.

**LOCATION:** From Clayton, SD go 5-miles west turn north on 422<sup>nd</sup> Ave for ½ mile east side of road

- 106.3 acres tillable, 12.45 acres in grass/low spots balance in road right of ways
- Soil rating of 59.2 with 14-different soils that makeup the soil profile.
- New buyer able to farm or lease out for 2024 crop year.
- CRP contract on 2.04 acres on east side pays \$163/acre until 2033. More info in packet.

**TO INSPECT THE PROPERTY:** We invite you to inspect the property at your convenience. Drone video footage and buyers packets can be viewed on <a href="https://www.wiemanauction.com">www.wiemanauction.com</a> or call the auctioneers at 800-251-3111 and packets can be mailed out. If you would like a private showing of the home and outbuildings contact the auctioneers.

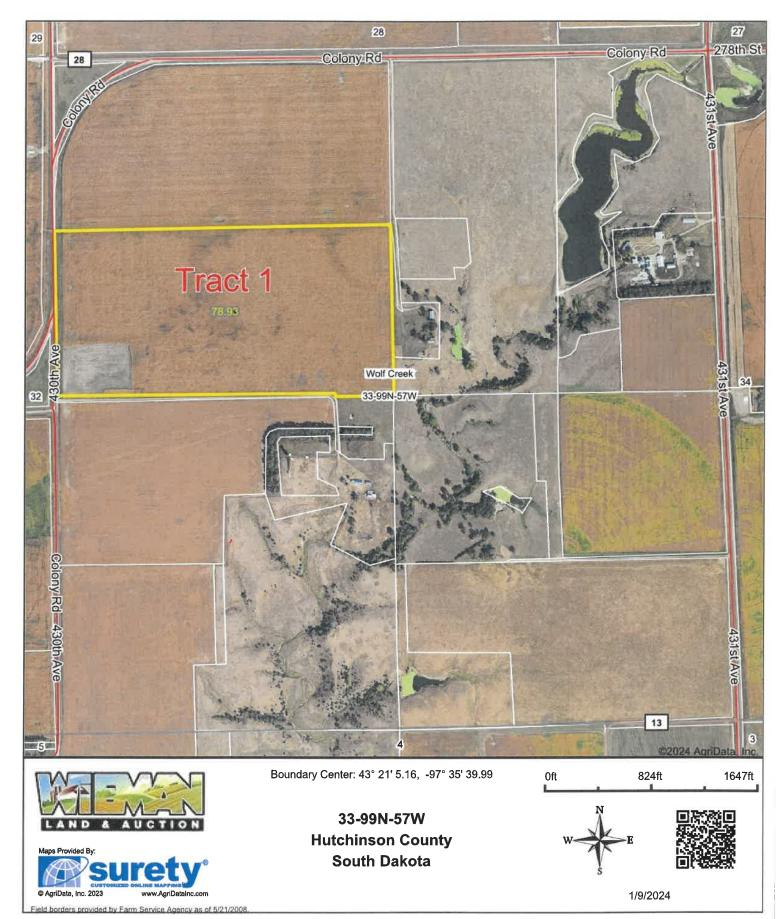
**TERMS:** Cash sale on all tracts with a 15% (non-refundable) down payment on auction day with the balance on or before April 1, 2024. Warranty deed to be granted with the cost of title insurance split 50-50 between buyer and seller. Buyers will be responsible for all 2024 taxes due in 2025. Sold subject to owners approval and all easements and restrictions of record. Remember auction held indoors at the Wieman Auction Facility.

# **HEIRS OF ARLENE BERTSCH – OWNERS**

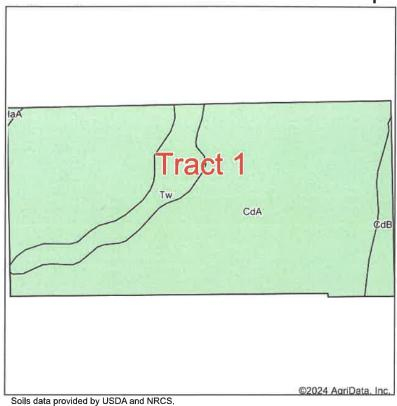
Wieman Land & Auction Co. Inc. Marion, SD 800-251-3111 www.wiemanauction.com

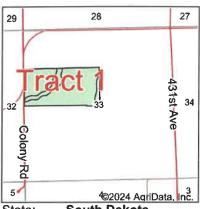
Bertsch Law Office Closing Attorney 605-387-5658

# **Aerial Map**



# Soils Map





State: South Dakota County: **Hutchinson** Location: 33-99N-57W Township: Wolf Creek

Acres: 78.93 Date: 1/9/2024





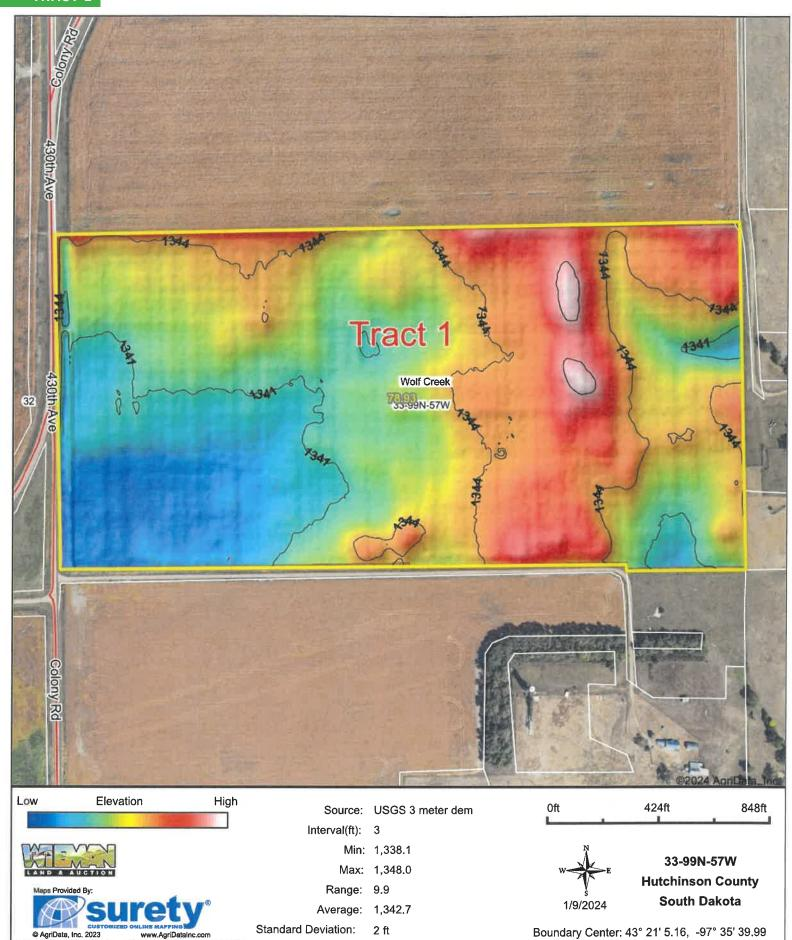


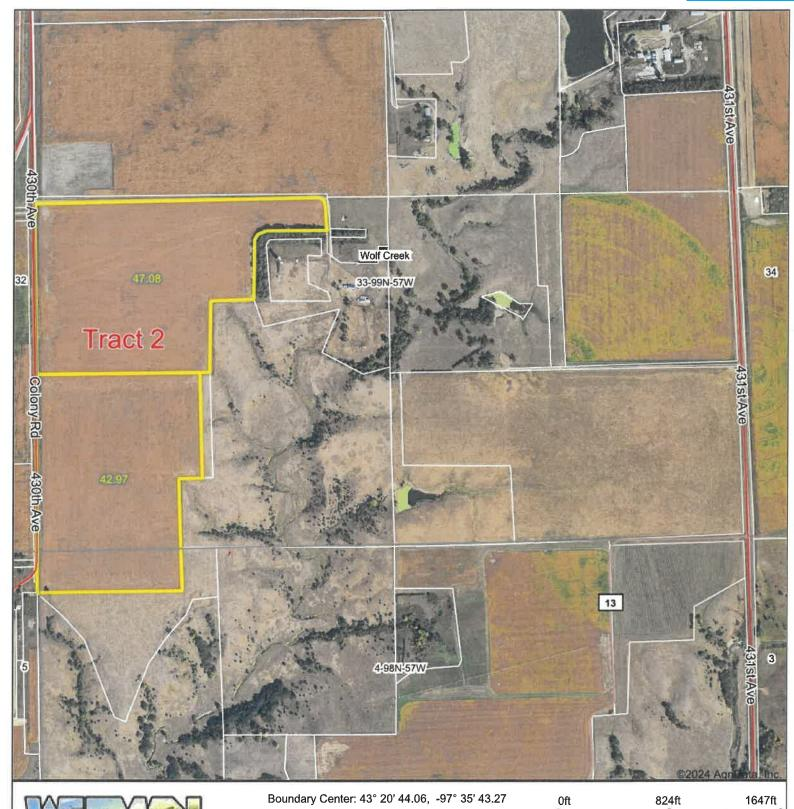
| Area | Symbol: SD602, Soil Area Version: 25        |       |                  |                  |                    |
|------|---|-------|------------------|------------------|--------------------|
| Code | Soil Description                            | Acres | Percent of field | Non-Irr Class *c | Productivity Index |
| CdA  | Clarno-Bonilla loams, 0 to 2 percent slopes | 68.30 | 86.5%            | lic              | 88                 |
| Tw   | Tetonka and Whitewood silty clay loams      | 7.36  | 9.3%             | IVw              | 73                 |
| CdB  | Clarno loam, 2 to 6 percent slopes          | 3.12  | 4.0%             | lle              | 82                 |
| HaA  | Hand loam, 0 to 2 percent slopes            | 0.15  | 0.2%             | llc              | 86                 |
|      | 7)  |       | Weighted Average | 2.19             | 86.4               |

<sup>\*</sup>c: Using Capabilities Class Dominant Condition Aggregation Method

Soils data provided by USDA and NRCS.

# **Topography Hillshade**



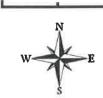






Boundary Center: 43° 20' 44.06, -97° 35' 43.27

33-99N-57W **Hutchinson County South Dakota** 

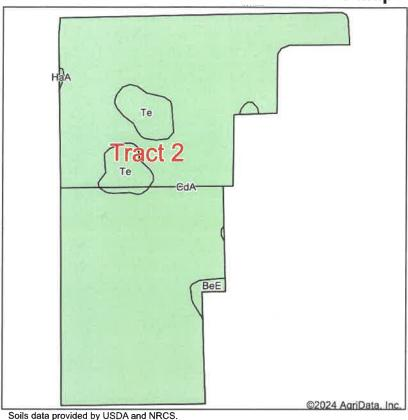


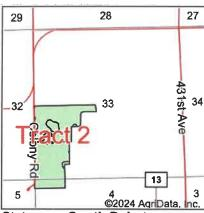


1/9/2024

# TRACT 2

# Soils Map





State: South Dakota
County: Hutchinson
Location: 33-99N-57W
Township: Wolf Creek

Acres: 90.05
Date: 1/9/2024



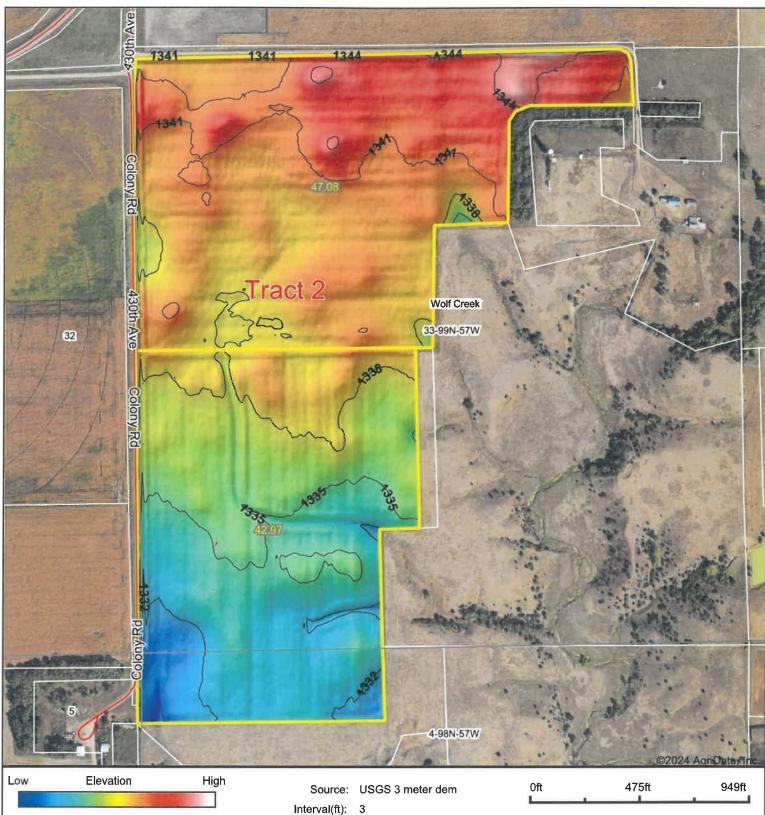




| 00110 0 | and provided by GOD/ (and 11100).           |       |                  |                  |                    |
|---------|---|-------|------------------|------------------|--------------------|
| Area    | Symbol: SD602, Soil Area Version: 25        |       |                  |                  |                    |
| Code    | Soil Description                            | Acres | Percent of field | Non-Irr Class *c | Productivity Index |
| CdA     | Clarno-Bonilla loams, 0 to 2 percent slopes | 83.52 | 92.7%            | llc              | 88                 |
| Те      | Tetonka silt loam, 0 to 1 percent slopes    | 5.41  | 6.0%             | IVw              | 56                 |
| BeE     | Betts-Ethan loams, 15 to 40 percent slopes  | 1.03  | 1.1%             | VIIe             | 18                 |
| HaA     | Hand loam, 0 to 2 percent slopes            | 0.09  | 0.1%             | llc              | 86                 |
|         |   |       | Weighted Average | 2.18             | 85.3               |

\*c: Using Capabilities Class Dominant Condition Aggregation Method

Soils data provided by USDA and NRCS.







Min: 1,328.4 Max: 1,347.6 Range: 19.2 Average: 1,338.0


Standard Deviation: 3.48 ft

33-99N-57W **Hutchinson County South Dakota** 1/9/2024

Boundary Center: 43° 20' 44.06, -97° 35' 43.27

# **SALE DRAWING - TRACTS 1 & 2**

IN THE NORTHWEST QUARTER AND SOUTHWEST QUARTER OF SECTION 33, TOWNSHIP 99 NORTH, RANGE 57 WEST OF THE 5TH PRINCIPAL MERIDIAN, HUTCHINSON COUNTY, SOUTH DAKOTA, AND IN THE NORTHWEST QUARTER OF SECTION 4, TOWNSHIP 98 NORTH, RANGE 57 WEST OF THE 5TH PRINCIPAL MERIDIAN, HUTCHINSON COUNTY, SOUTH DAKOTA.



OWNERS: ARIE D. BERTSCH, AUDREY J. ZEEB, KENNETH D. BERTSCH, MARLYS K. HUBER, JULIE A. McBEE

**CLIENT: WIEMAN LAND AND AUCTION** 

#### LEGEND:

SET PROPERTY CORNER

∆ SECTION CORNER
 AC. ACRES
 R/W RIGHT—OF—WAY

PREVIOUSLY PLATTED LINE
 RIGHT OF WAY LINE

NOTES: BASIS OF BEARINGS IS UTM-ZONE 14. PROJECT #23-742 DRAWN BY: JEB



HUTCHINSON COUNTY, SOUTH DAKOTA, AND IN THE WEST HALF OF THE NORTHWEST QUARTER OF SECTION 4, TOWNSHIP 98 NORTH, RANGE 57 WEST OF THE 5TH PRINCIPAL MERIDIAN, HUTCHINSON COUNTY, SOUTH DAKOTA.

#### **TOTAL ACRES FOR TRACT 1**

77.68 ACRES±

[INCLUDING 0.43 AC.± OF R/W (EASEMENT) & EXCLUDING 0.90 AC.± (LOT R-4)]

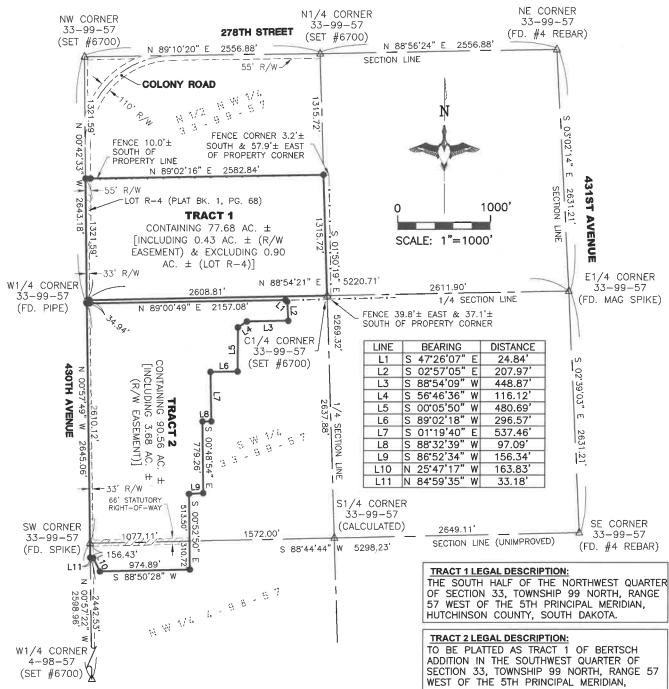
#### **TOTAL ACRES FOR TRACT 2**

90.56 ACRES±

[INCLUDING 3.68 AC.± OF R/W (EASEMENT)]

#### SALE DRAWING - TRACTS 1 & 2

IN THE NORTHWEST QUARTER AND SOUTHWEST QUARTER OF SECTION 33, TOWNSHIP 99 NORTH, RANGE 57 WEST OF THE 5TH PRINCIPAL MERIDIAN, HUTCHINSON COUNTY, SOUTH DAKOTA, AND IN THE NORTHWEST QUARTER OF SECTION 4, TOWNSHIP 98 NORTH, RANGE 57 WEST OF THE 5TH PRINCIPAL MERIDIAN, HUTCHINSON COUNTY, SOUTH DAKOTA.



OWNERS: ARIE D. BERTSCH, AUDREY J. ZEEB, KENNETH D. BERTSCH, MARLYS K. HUBER, JULIE A. McBEE

**CLIENT: WIEMAN LAND AND AUCTION** 

#### LEGEND:

SET PROPERTY CORNER Δ SECTION CORNER AC. **ACRES** R/W RIGHT-OF-WAY PREVIOUSLY PLATTED LINE RIGHT OF WAY LINE

NOTES: BASIS OF BEARINGS IS UTM-ZONE 14. PROJECT #23-742 DRAWN BY: JEB



WEST OF THE 5TH PRINCIPAL MERIDIAN, HUTCHINSON COUNTY, SOUTH DAKOTA, AND IN THE WEST HALF OF THE NORTHWEST QUARTER OF SECTION 4, TOWNSHIP 98 NORTH, RANGE 57 WEST OF THE 5TH PRINCIPAL MERIDIAN, HUTCHINSON COUNTY, SOUTH DAKOTA.

#### **TOTAL ACRES FOR TRACT 1**

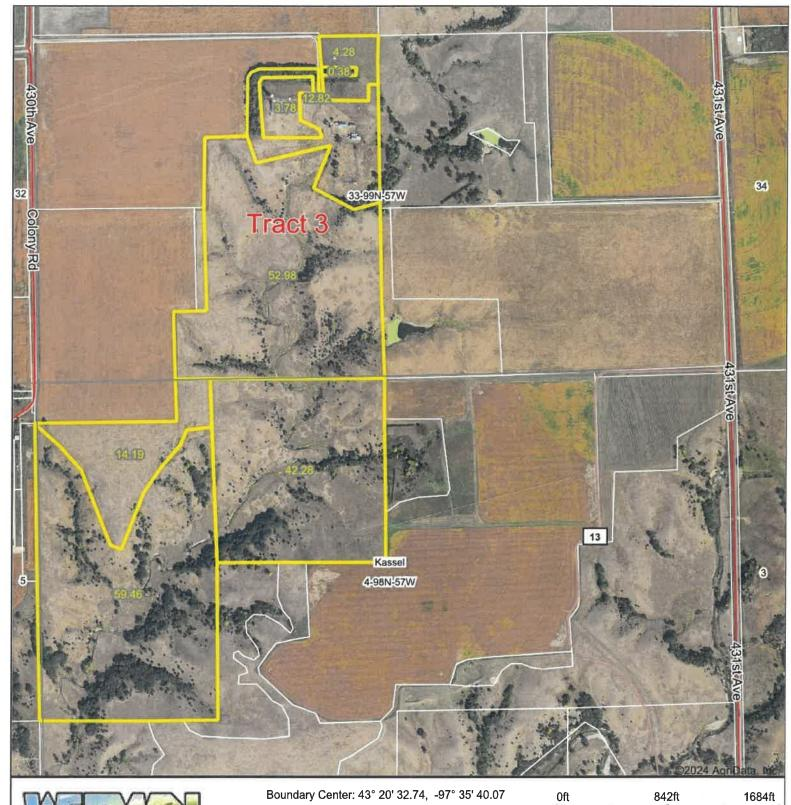
77.68 ACRES±

[INCLUDING 0.43 AC. ± OF R/W (EASEMENT) & EXCLUDING 0.90 AC.± (LOT R-4)]

#### **TOTAL ACRES FOR TRACT 2**

90.56 ACRES±

[INCLUDING 3.68 AC. $\pm$  OF R/W (EASEMENT)]







Boundary Center: 43° 20' 32.74, -97° 35' 40.07

33-99N-57W **Hutchinson County South Dakota** 

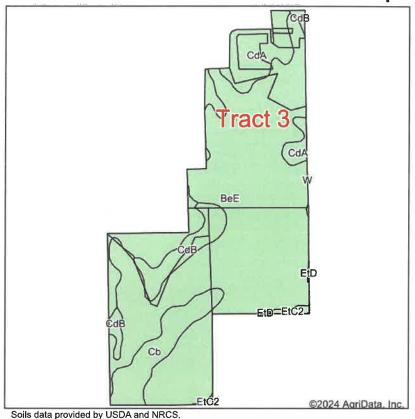


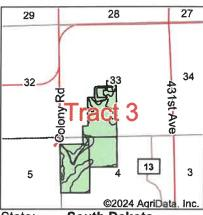


1/9/2024

# TRACT 3

# Soils Map





State: South Dakota
County: Hutchinson
Location: 4-98N-57W
Township: Kassel
Acres: 190.17



Date:



1/9/2024



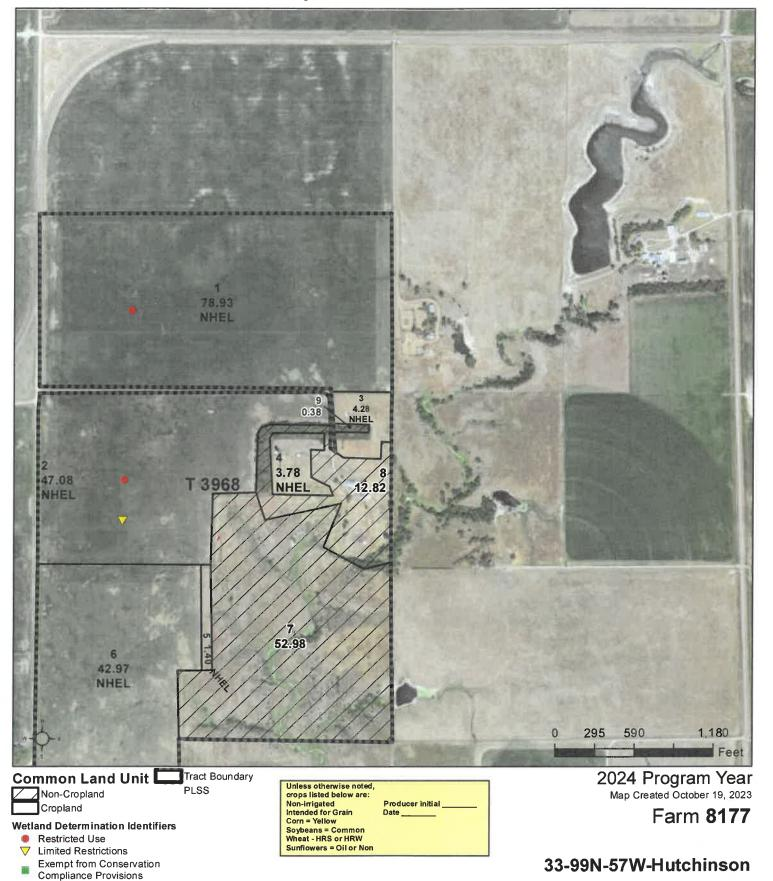
| Area | Symbol: SD602, Soil Area Version: 25                           |        |                  |                  |                    |
|------|--|--------|------------------|------------------|--------------------|
| Code | Soil Description   | Acres  | Percent of field | Non-Irr Class *c | Productivity Index |
| BeE  | Betts-Ethan loams, 15 to 40 percent slopes                     | 133.70 | 70.3%            | VIIe             | 18                 |
| CdA  | Clarno-Bonilla loams, 0 to 2 percent slopes                    | 28.20  | 14.8%            | llc              | 88                 |
| Cb   | Bon loam, channeled, 0 to 2 percent slopes, frequently flooded | 14.97  | 7.9%             | VIw              | 34                 |
| CdB  | Clarno loam, 2 to 6 percent slopes                             | 11.92  | 6.3%             | lle              | 82                 |
| EtC2 | Ethan-Betts loams, 6 to 9 percent slopes, eroded               | 1.22   | 0.6%             | Vle              | 49                 |
| EtD  | Ethan-Betts loams, 9 to 15 percent slopes                      | 0.1%   | Vle              | 30               |                    |
|      |  | We     | eighted Average  | 5.86             | 33.9               |

<sup>\*</sup>c: Using Capabilities Class Dominant Condition Aggregation Method

Soils data provided by USDA and NRCS.



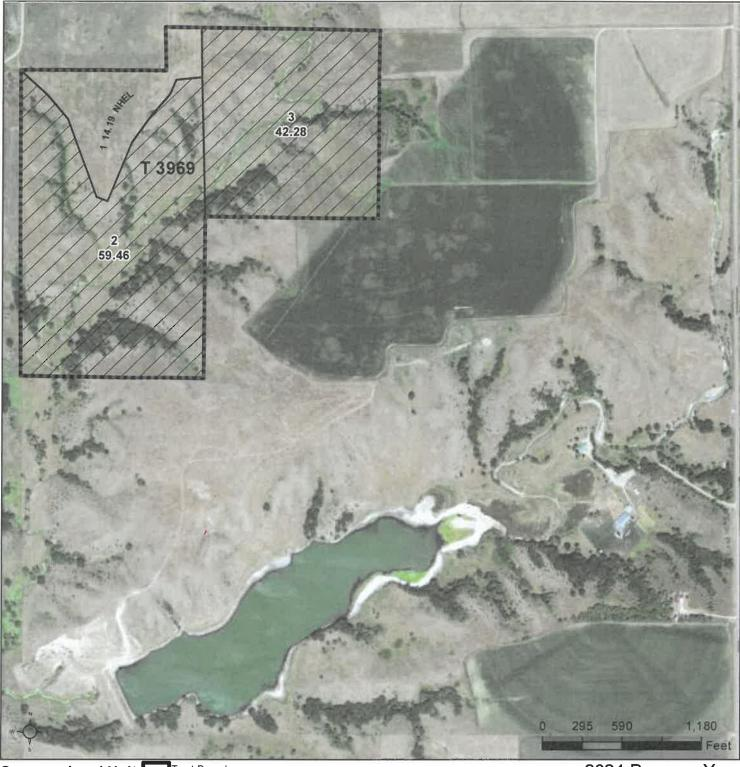
# **Hutchinson County, South Dakota**



United States Department of Agriculture (USDA) Farm Service Agency (FSA) maps are for FSA Program administration only. This map does not represent a legal survey or reflect actual ownership; rather it depicts the information provided directly from the producer and/or National Agricultural Imagery Program (NAIP) imagery. The producer accepts the data 'as is' and assumes all risks associated with its use. USDA-FSA assumes no responsibility for actual or consequential damage incurred as a result of any user's reliance on this data outside FSA Programs. Wetland identifiers do not represent the size, shape, or specific determination of the area. Refer to your original determination (CPA-026 and attached maps) for exact boundaries and determinations or contact USDA Natural Resources Conservation Service (NRCS).



# **Hutchinson County, South Dakota**



Common Land Unit

nmon Land Ur Non-Cropland Tract Boundary
PLSS

crops listed below are: Non-irrigated Intended for Grain Corn = Yellow Soybeans = Common Wheat - HRS or HRW Sunflowers = Oil or Non

Unless otherwise noted

Producer initial

2024 Program Year Map Created October 19, 2023

Farm 8179

# Wetland Determination Identifiers

Restricted Use

Cropland

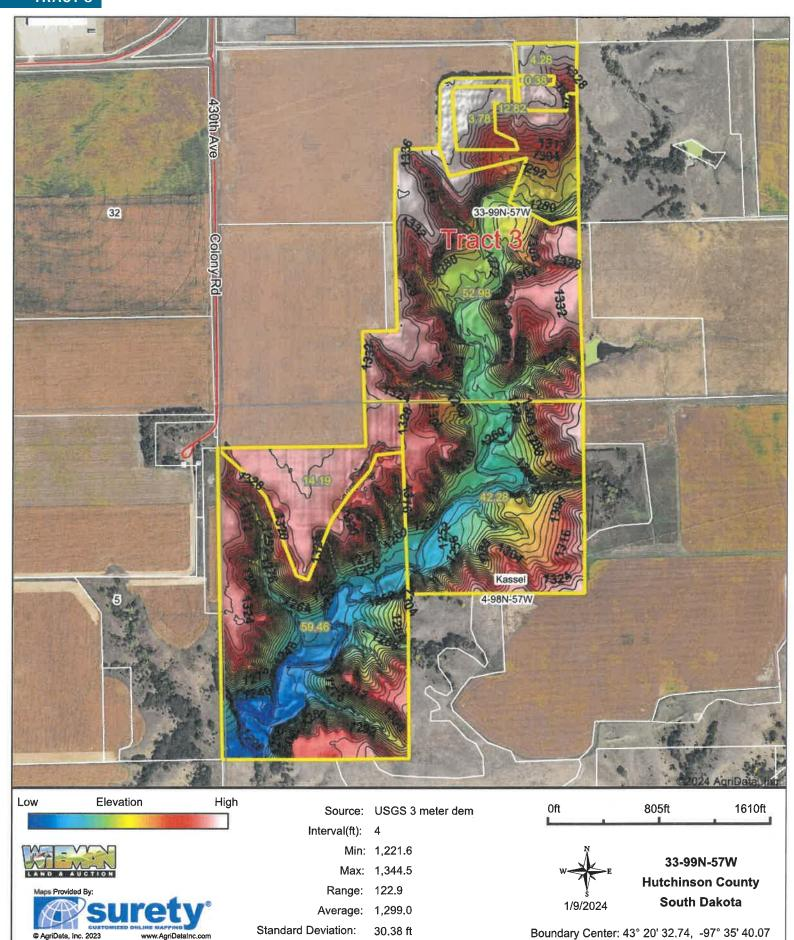
Limited Restrictions

Exempt from Conservation Compliance Provisions

# 4-98N-57W-Hutchinson

United States Department of Agriculture (USDA) Farm Service Agency (FSA) maps are for FSA Program administration only. This map does not represent a legal survey or reflect actual ownership; rather it depicts the information provided directly from the producer and/or National Agricultural Imagery Program (NAIP) imagery. The producer accepts the data 'as is' and assumes all risks associated with its use. USDA-FSA assumes no responsibility for actual or consequential damage incurred as a result of any user's reliance on this data outside FSA Programs. Wetland identifiers do not represent the size, shape, or specific determination of the area. Refer to your original determination (CPA-026 and attached maps) for exact boundaries and determinations or contact USDA Natural Resources Conservation Service (NRCS).

# **Topography Hillshade**



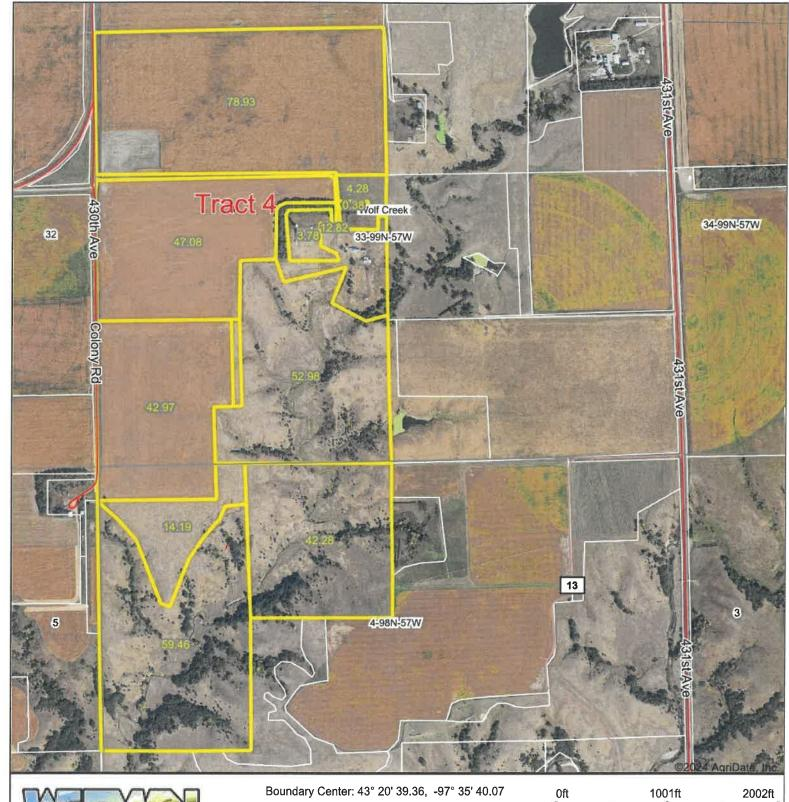








# **Aerial Map**







Boundary Center: 43° 20' 39.36, -97° 35' 40.07

33-99N-57W **Hutchinson County South Dakota** 





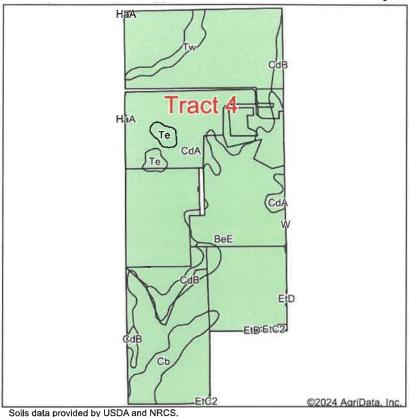
2002ft

1/9/2024

Field borders provided by Farm Service Agency as of 5/21/2008

# TRACT 4

# Soils Map





State: South Dakota
County: Hutchinson
Location: 33-99N-57W
Township: Wolf Creek

Acres: **359.15**Date: **1/9/2024** 







| Solis | data provided by USDA and INRCS.                               |        | • . g.,          |                  | S                  |
|-------|--|--------|------------------|------------------|--------------------|
| Area  | a Symbol: SD602, Soil Area Version: 25                         |        |                  |                  |                    |
| Code  | Soil Description   | Acres  | Percent of field | Non-Irr Class *c | Productivity Index |
| CdA   | Clarno-Bonilla loams, 0 to 2 percent slopes                    | 180.02 | 50.1%            | llc              | 88                 |
| BeE   | Betts-Ethan loams, 15 to 40 percent slopes                     | 134.73 | 37.5%            | VIIe             | 18                 |
| CdB   | Clarno loam, 2 to 6 percent slopes                             | 15.04  | 4.2%             | lle              | 82                 |
| Cb    | Bon loam, channeled, 0 to 2 percent slopes, frequently flooded | 14.97  | 4.2%             | VIw              | 34                 |
| Tw    | Tetonka and Whitewood silty clay loams                         | 7.36   | 2.0%             | IVw              | 73                 |
| Те    | Tetonka silt loam, 0 to 1 percent slopes                       | 5.41   | 1.5%             | IVw              | 56                 |
| EtC2  | Ethan-Betts loams, 6 to 9 percent slopes, eroded               | 1.22   | 0.3%             | Vle              | 49                 |
| HaA   | Hand loam, 0 to 2 percent slopes                               | 0.24   | 0.1%             | lic              | 86                 |
| EtD   | Ethan-Betts loams, 9 to 15 percent slopes                      | 0.16   | 0.0%             | Vle              | 30                 |
|       |  | We     | eighted Average  | 4.13             | 58.3               |

\*c: Using Capabilities Class Dominant Condition Aggregation Method

Soils data provided by USDA and NRCS.

# restrat are UD


# **Certified Wetland Determination**


NW

Field Office: Parkston FO
Certified By: D Hobbick
Legal Desc: 33-99-57

Agency: USDA-NRCS Certified Date: 8/15/2013

Tract: 3968





|   |     |     |       |       |       | Feet  |
|---|-----|-----|-------|-------|-------|-------|
| 0 | 365 | 730 | 1,460 | 2,190 | 2,920 | 3,650 |

W Wetland

FW Farmed Wetland Drained or modified & cropped prior to 12-23-1985, but still meets wetland criteria


PC Prior Converted

NW Non Wetland

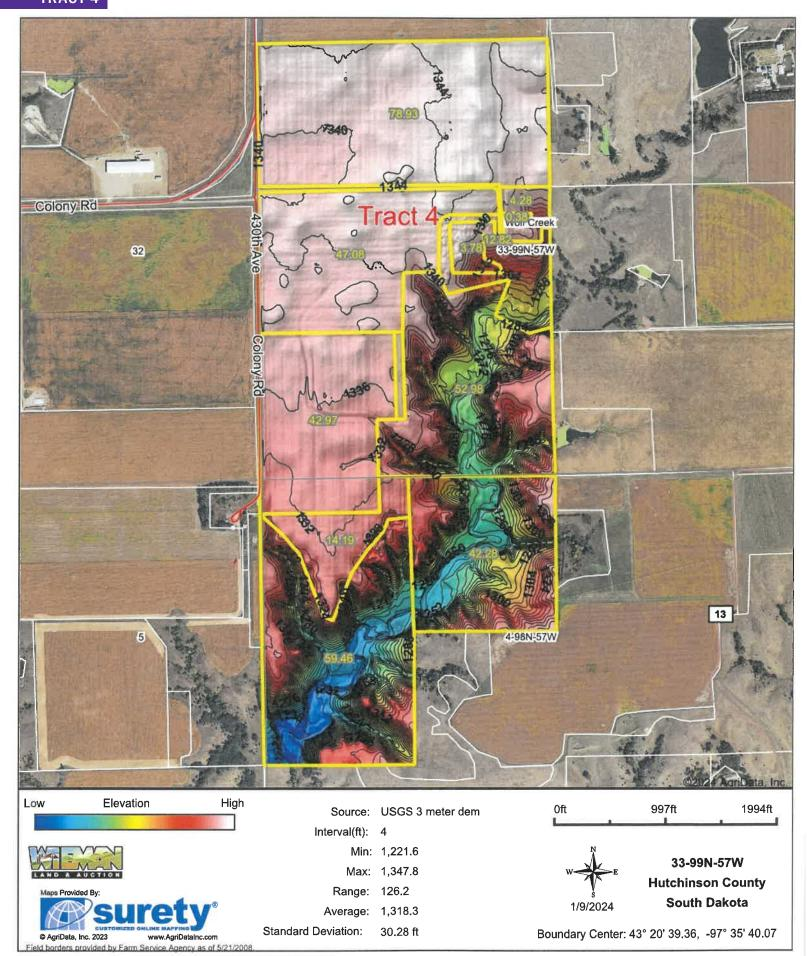
See NRCS CPA-O26E for definitions and additional info.

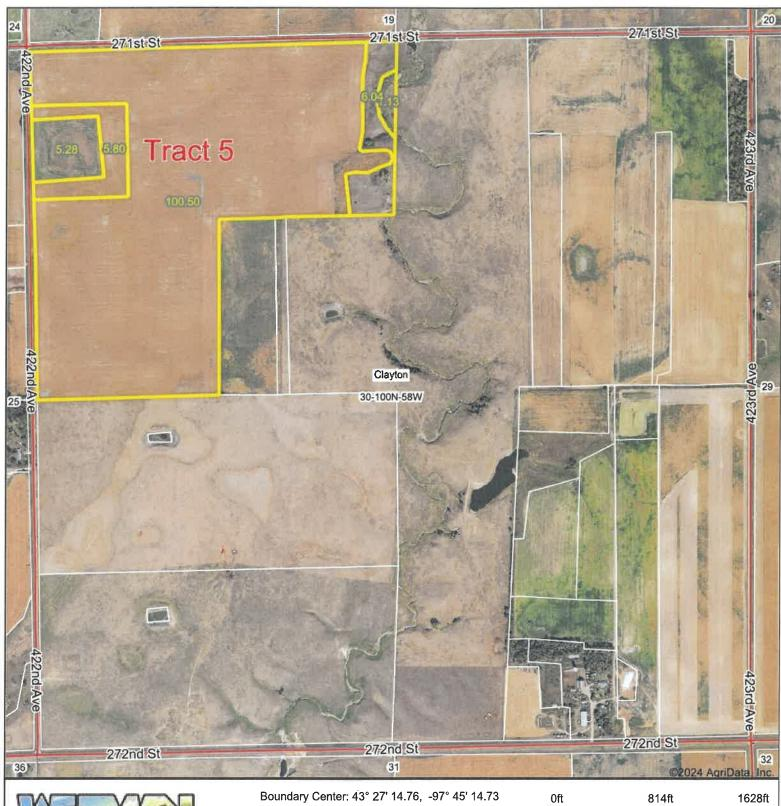






# **Topography Hillshade**









30-100N-58W **Hutchinson County South Dakota** 

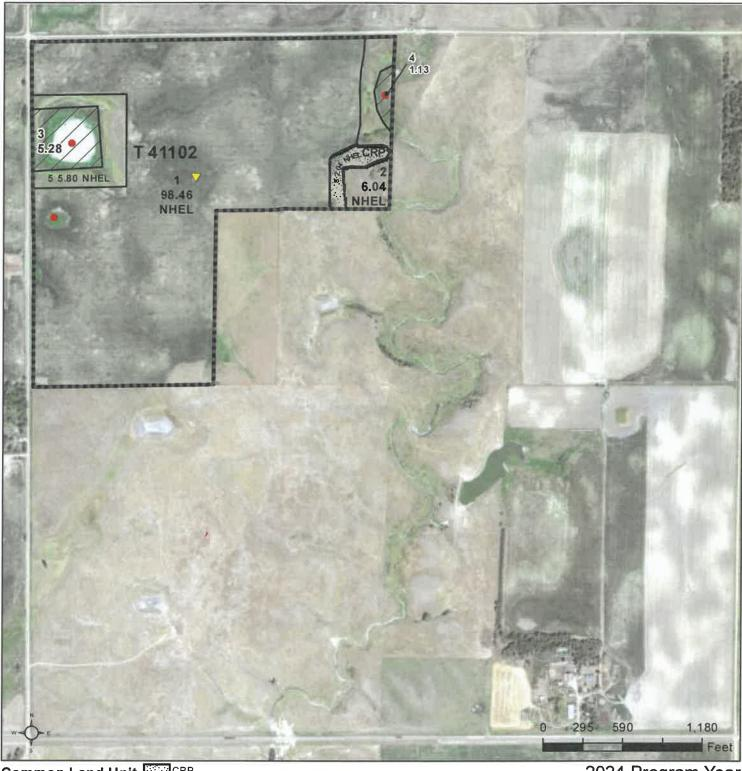




1/9/2024



# **Hutchinson County, South Dakota**



# **Common Land Unit**

Non-Cropland
Cropland

CRP
Tract Boundary
PLSS

crops listed below are:
Non-irrigated
Intended for Grain
Corn = Yellow
Soybeans = Common
Wheat - HRS or HRW
Sunflowers = Oil or Non

2024 Program Year Map Created October 19, 2023

Farm **8179** 

# Wetland Determination Identifiers

Restricted Use

// Limited Restrictions

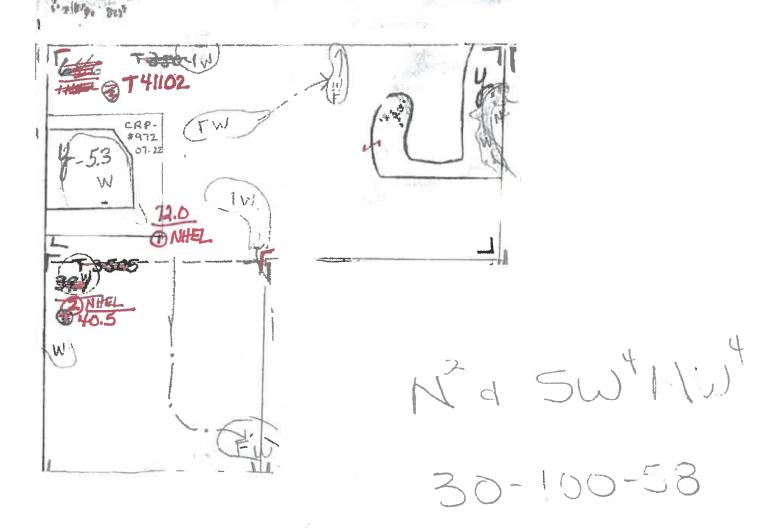
Exempt from Conservation Compliance Provisions

# 30-100N-58W-Hutchinson

United States Department of Agriculture (USDA) Farm Service Agency (FSA) maps are for FSA Program administration only. This map does not represent a legal survey or reflect actual ownership; rather it depicts the information provided directly from the producer and/or National Agricultural Imagery Program (NAIP) Imagery. The producer accepts the data 'as is' and assumes all risks associated with its use. USDA-FSA assumes no responsibility for actual or consequential damage incurred as a result of any user's reliance on this data outside FSA Programs. Wetland identifiers do not represent the size, shape, or specific determination of the area. Refer to your original determination (CPA-026 and attached maps) for exact boundaries and determinations or contact USDA Natural Resources Conservation Service (NRCS).

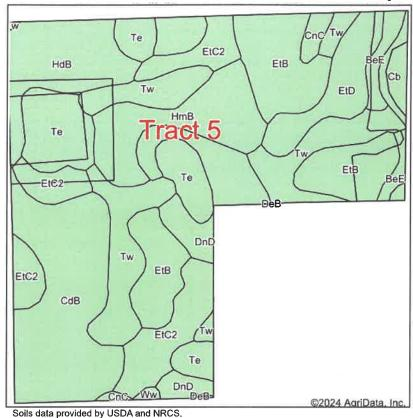
Producer initial

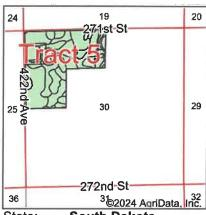
# NOT TO



# **TRACT 5**

# Soils Map





State: South Dakota County: Hutchinson Location: 30-100N-58W

Township: Clayton Acres: 118.75 1/9/2024 Date:



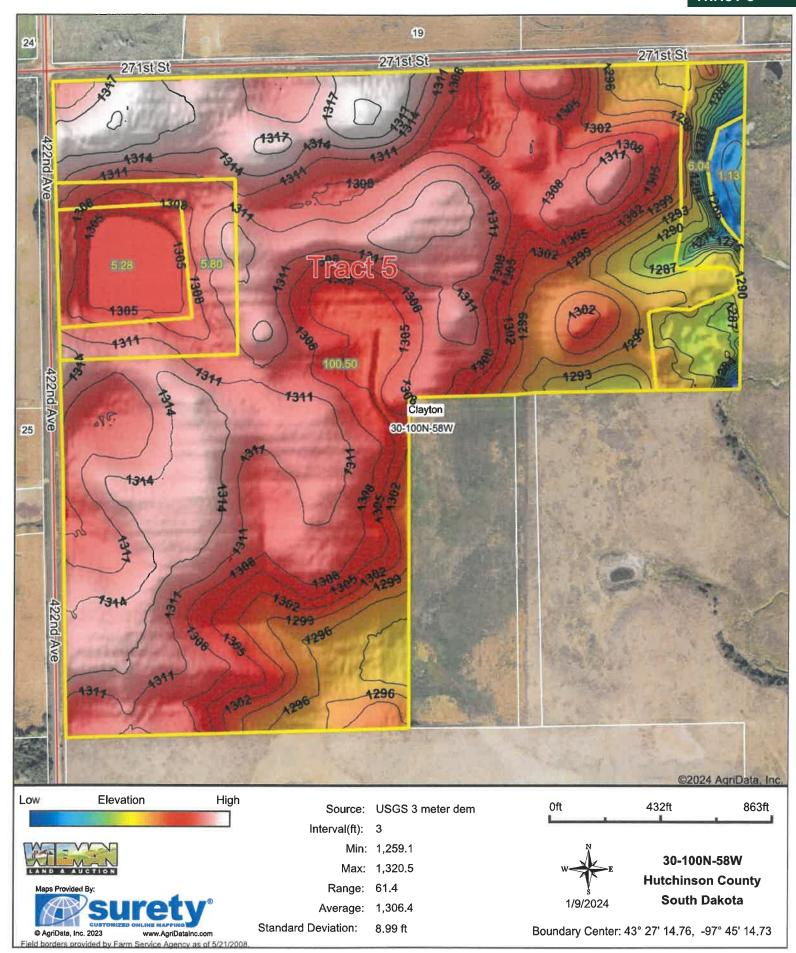




| Area | a Symbol: SD602, Soil Area Version: 25                         |       |                  |                  |                    |
|------|--|-------|------------------|------------------|--------------------|
| Code | Soil Description   | Acres | Percent of field | Non-Irr Class *c | Productivity Index |
| EtB  | Ethan-Betts loams, 3 to 6 percent slopes                       | 19.27 | 16.2%            | Ille             | 61                 |
| CdB  | Clarno loam, 2 to 6 percent slopes                             | 18.60 | 15.7%            | lle              | 82                 |
| Tw   | Tetonka and Whitewood silty clay loams                         | 16.99 | 14.3%            | IVw              | 73                 |
| EtC2 | Ethan-Betts loams, 6 to 9 percent slopes, eroded               | 12.96 | 10.9%            | Vle              | 49                 |
| Те   | Tetonka silt loam, 0 to 1 percent slopes                       | 11.45 | 9.6%             | IVw              | 56                 |
| HmB  | Henkin fine sandy loam, 2 to 6 percent slopes                  | 9.80  | 8.3%             | IIIe             | 55                 |
| HdB  | Hand-Davison loams, 2 to 6 percent slopes                      | 9.41  | 7.9%             | lle              | 80                 |
| DnD  | Delmont-Talmo complex, 6 to 12 percent slopes                  | 8.05  | 6.8%             | Vle              | 16                 |
| EtD  | Ethan-Betts loams, 9 to 15 percent slopes                      | 6.03  | 5.1%             | Vle              | 30                 |
| BeE  | Betts-Ethan loams, 15 to 40 percent slopes                     | 2.41  | 2.0%             | Vile             | 18                 |
| Cb   | Bon loam, channeled, 0 to 2 percent slopes, frequently flooded | 2.21  | 1.9%             | Vlw              | 34                 |
| CnC  | Clarno-Ethan-Bonilla loams, 2 to 9 percent slopes              | 1.23  | 1.0%             | Ille             | 69                 |
| Ww   | Worthing silty clay loam, 0 to 1 percent slopes                | 0.26  | 0.2%             | Vw               | 30                 |
| DeB  | Delmont loam, 2 to 6 percent slopes                            | 0.08  | 0.1%             | IVe              | 39                 |
|      |  | W     | eighted Average  | 3.83             | 59.2               |

<sup>\*</sup>c: Using Capabilities Class Dominant Condition Aggregation Method

Soils data provided by USDA and NRCS.



|  |  |   |  |  |  | Page 1 of 1  |
|--|--|---|--|--|--|--|
| CRP-1 U.S. DEPARTMENT (07-06-20) Commodity Cre   | OF AGRICULTURedit Corporation  | E   | 1. ST.   |  | ADMIN, LOCATION<br>067   | 2. SIGN-UP<br>NUMBER   |
|  |  |   | 2 00   | NTRACT NUMB  |  | 5.9  |
| CONSERVATION RESERV  | A CONTRACT   | 3. 00   |  |  | 4. ACRES FOR ENROLLMENT  |  |
| 00.102.11.11.11.11.11.12.02.11.1   | E i itooitoti  | " OOM TOAOT   |  | T 1 s  | 809A   | 2.04   |
| 5A. COUNTY FSA OFFICE ADDRESS (Inc   | clude Zip Code)  |   | 6. TR  | ACT NUMBER   | 7. CONTRACT PERIO  | D  |
| HUTCHINSON COUNTY FARM SERVICE AC  | GENCY  |   |  | 41100  | FROM: (MM-DD-YYYY)   | TO: (MM-DD-YYYY)   |
| 701 PLUM ST SUITE 1<br>PARKSTON, SD57366-2029  |  |   |  | 41102  | 01-01-2023   | 09-30-2033   |
| 2.114.010.17 000 000 2025  |  |   |  |  |  |  |
| *  |  |   |  | NUP TYPE:<br>tinuous   |  |  |
| 5B. COUNTY FSA OFFICE PHONE NUMI   | BER  |   | COIN   | cindods  |  |  |
| (Include Area Code): (605) 928-7925  THIS CONTRACT is entered into between the   |  |   |  |  |  |  |
| (referred to as "the Participant".) The Partic<br>CCC for the stipulated contract period from<br>acreage the Conservation Plan developed fi<br>comply with the terms and conditions conta<br>Program Contract (referred to as "Appendix<br>applicable contract period. The terms and<br>thereto. BY SIGNING THIS CONTRACT PAR<br>addendum thereto; and, CRP-2, CRP-2C, CR  | the date the Cont<br>or such acreage a<br>nined in this Contr<br>"). By signing be<br>conditions of this<br>CTICIPANTS ACKN  | ract is executed by the<br>nd approved by the<br>act, including the Aj<br>low, the Participant<br>contract are contain<br>IOWLEDGE RECEIP   | the CCC. The<br>CCC and the F<br>opendix to this<br>acknowledges<br>ed in this Forn  | Participant also a<br>Participant. Addit<br>S Contract, entitle<br>Peceipt of a copy<br>on CRP-1 and in the  | agrees to implement on<br>tionally, the Participant and<br>ad Appendix to CRP-1, C<br>y of the Appendix/Apper<br>the CRP-1 Appendix and  | such designated<br>and CCC agree to<br>onservation Reserve<br>adices for the<br>any addendum   |
| 9A. Rental Rate Per Acre \$ 163.   | 18   | 10. Identification  | n of CRP La  | nd (See Page   | 2 for additional space   |  |
| 9B. Annual Contract Payment \$ 333.  | 00   | A. Tract No.  | B. Field No.   |  |  | E. Total Estimated<br>Cost-Share   |
| 9C. First Year Payment \$  |  | 41102   | 0008   | CP43   | 2,04   | \$ 200.00  |
| (Item 9C is applicable only when the first year prorated.)   | ar payment is  |   |  |  |  |  |
| 11. PARTICIPANTS (If more than   | three individua  | ls are signing, s   | ee Page 3.)  |  |  |  |
| A(1) PARTICIPANT'S NAME AND  | (2) SHARE  | (3) SIGNATURE (   | Зу)  |  | ATIONSHIP OF THE   | (5) DATE   |
| ADDRESS (Include Zip Code) ARLENE H BERTSCH. BER REP FO BOX 535 MEXMO, SOS7045-0535  | 100.00%  | Harrett O 6   | Rated  | REPRESEN   | SIGNING IN THE ITATIVE CAPACITY  | (MM-DD-YYYY)   |
| B(1) PARTICIPANT'S NAME AND  | (2) SHARE  | (3) SIGNATURE (E  | Зу)  |  | ATIONSHIP OF THE   | (5) DATE   |
| ADDRESS (Include Zip Code)   |  |   |  |  | SIGNING IN THE   | (MM-DD-YYYY)   |
|  | %  |   |  | REPRESEN   | ITATIVE CAPACITY   |  |
| C(1) PARTICIPANT'S NAME AND<br>ADDRESS (Include Zip Code)  | (2) SHARE  | (3) SIGNATURE (E  | Зу)  | INDIVIDUAL   | ATIONSHIP OF THE<br>L SIGNING IN THE<br>ITATIVE CAPACITY   | (5) DATE<br>(MM-DD-YYYY)   |
| 40 000 1105 01111  |  | <br>  |  | L  |  |  |
| 12. CCC USE ONLY A. SIGNATUR   | RE OF CCC REF  | PRESENTATIVE  |  |  |  | B. DATE<br>(MM-DD-YYYY)  |
| NOTE: The following statement is made in acco- is the Commodity Credit Corporation Chi- 3831 et seq.), the Agricultural Improveme<br>receive benefits under the Conservation<br>Tribal agencies, and nongovernmental e-<br>identified in the System of Records Notic<br>the requested information will result in a de-<br>Paperwork Reduction Act (PRA) Statement Civil fraud, privacy, and other statutes<br>In accordance with Federal civil rights law and U.S. | arter Act (15 U.S.C. int Act of 2018 (Pub. Reserve Program. Intities that have been e for USDA/FSA-2, Idetermination of inelignent: The informatics may be applicable to | 714 et seq.), the Food S<br>L. 115-334) and 7 CFE<br>The information collecte<br>in authorized access to<br>Farm Records File (Aut<br>gibility to participate in a<br>on collection is exempts<br>to the information provic | Security Act of 19<br>R Part 1410. The<br>ed on this form m<br>the information k<br>omated). Provide<br>and receive bene<br>ed from PRA as seled. RETURN T | 985 (16 U.S.C. 380<br>a information will be<br>any be disclosed to<br>by statute or regulat<br>ling the requested in<br>fits under the Cons<br>specified in 16 U.S.<br>HIS COMPLETED | 1 et seq.), the Agricultural A<br>used to determine eligibility<br>other Federal, State, Local<br>tion and/or as described in a<br>information is voluntary. How<br>ervation Reserve Program.<br>C. 3846(b)(1). The provision<br>FORM TO YOUR COUNTY | ct of 2014 (16 U.S.C. to participate in and government agencies, pplicable Routine Uses wever, failure to furnish as of appropriate criminal FSA OFFICE. |

In accordance with Federal civil rights law and U.S. Department of Agriculture (USDA) civil rights regulations and policies, the USDA, its Agencies, offices, and employees, and institutions participating in or administering USDA programs are prohibited from discriminating based on race, color, national origin, religion, sex, gender identity (including gender expression), sexual orientation, disability, age, marital status, family/parental status, income derived from a public assistance program, political beliefs, or reprisal or retaliation for prior civil rights activity, in any program or activity conducted or funded by USDA (not all bases apply to all programs). Remedies and complaint filing deadlines vary by program or incident.

Persons with disabilities who require alternative means of communication for program information (e.g., Braille, large print, audiotape, American Sign Language, etc.) should contact the responsible Agency or USDA's TARGET Center at (202) 720-2600 (voice and TTY) or contact USDA through the Federal Relay Service at (800) 877-8339. Additionally, program information may be made available in languages other than English.

To file a program discrimination complaint, complete the USDA Program Discrimination Complaint Form, AD-3027, found online at <a href="http://www.ascr.usda.gov/complaint-filing\_cust.html">http://www.ascr.usda.gov/complaint-filing\_cust.html</a> and at any USDA office or write a letter addressed to USDA and provide in the letter all of the information requested in the form. To request a copy of the complaint form, call (866) 632-9992. Submit your completed form or letter to USDA by: (1) mail: U.S. Department of Agriculture Office of the Assistant Secretary for Civil Rights 1400 Independence Avenue, SW Washington, D.C. 20250-9410; (2) fax: (202) 690-7442; or (3) email: <a href="mailto:program.intake@usda.gov">program.intake@usda.gov</a>. USDA is an equal opportunity provider, employer, and lender.

**SOUTH DAKOTA** HUTCHINSON

Form: FSA-156EZ

**United States Department of Agriculture** Farm Service Agency

**FARM: 8177** 

Prepared: 1/9/24 9:06 AM CST

Crop Year: 2024

**Abbreviated 156 Farm Record** 

**Operator Name** 

: JUSTIN EWALD ZEEB

**CRP Contract Number(s)** 

See Page 2 for non-discriminatory Statements.

: None

Recon ID

**Transferred From** 

: None

ARCPLC G/I/F Eligibility

: Eligible

| Farm Land Data        |                       |               |          |        |         |      |           |                         |                     |  |
|-----------------------|-----------------------|---------------|----------|--------|---------|------|-----------|-------------------------|---------------------|--|
| Farmland              | Cropland              | DCP Cropland  | WBP      | EWP    | WRP     | GRP  | Sugarcane | Farm Status             | Number Of<br>Tracts |  |
| 244.62                | 178.44                | 178.44        | 0.00     | 0.00   | 0.00    | 0.00 | 0.0       | Active                  | 1                   |  |
| State<br>Conservation | Other<br>Conservation | Effective DCP | Cropland | Double | Cropped | CRP  | MPL       | DCP Ag.Rel.<br>Activity | SOD                 |  |
| 0.00                  | 0.00                  | 178.44        | 1        | 0.     | 00      | 0.00 | 0.00      | 0.00                    | 0.00                |  |

|                | Crop Election Choice |                     |
|----------------|----------------------|---------------------|
| ARC Individual | ARC County           | Price Loss Coverage |
| None           | CORN, SOYBN          | None                |

| DCP Crop Data |            |                                |           |     |  |  |  |  |
|---------------|------------|--------------------------------|-----------|-----|--|--|--|--|
| Crop Name     | Base Acres | CCC-505 CRP Reduction<br>Acres | PLC Yield | нір |  |  |  |  |
| Corn          | 66.20      | 0.00                           | 136       | 0   |  |  |  |  |
| Soybeans      | 65.00      | 0.00                           | 42        | 0   |  |  |  |  |

**TOTAL** 

131.20

0.00

# NOTES

**Tract Number** 

: 3968

Description

: I6L/SNW;SW 33-99-57 & 7.5 A in NNWNW 4-98-57

**FSA Physical Location** 

: SOUTH DAKOTA/HUTCHINSON

**ANSI Physical Location** 

SOUTH DAKOTA/HUTCHINSON

**BIA Unit Range Number** 

**HEL Status** 

: NHEL: No agricultural commodity planted on undetermined fields

**Wetland Status** 

: Tract contains a wetland or farmed wetland

**WL Violations** 

None

**Owners** 

ARLENE H BERTSCH ESTATE

**Other Producers** 

**DOUGLAS E ZEEB** 

Recon ID

: None

| Tract Land Data |          |              |      |      |      |      |           |  |  |
|-----------------|----------|--------------|------|------|------|------|-----------|--|--|
| Farm Land       | Cropland | DCP Cropland | WBP  | EWP  | WRP  | GRP  | Sugarcane |  |  |
| 244.62          | 178.44   | 178.44       | 0.00 | 0.00 | 0.00 | 0.00 | 0.0       |  |  |

SOUTH DAKOTA HUTCHINSON

Form: FSA-156EZ



**Abbreviated 156 Farm Record** 

**FARM**: 8177

Prepared: 1/9/24 9:06 AM CST

Crop Year: 2024

#### Tract 3968 Continued ...

| State<br>Conservation | Other<br>Conservation | Effective DCP Cropland | Double Cropped | CRP  | MPL  | DCP Ag. Rel Activity | SOD  |
|-----------------------|-----------------------|------------------------|----------------|------|------|----------------------|------|
| 0.00                  | 0.00                  | 178.44                 | 0.00           | 0.00 | 0.00 | 0.00                 | 0.00 |

| DCP Crop Data |            |                             |           |  |  |  |  |
|---------------|------------|-----------------------------|-----------|--|--|--|--|
| Crop Name     | Base Acres | CCC-505 CRP Reduction Acres | PLC Yield |  |  |  |  |
| Corn          | 66.20      | 0.00                        | 136       |  |  |  |  |
| Soybeans      | 65.00      | 0.00                        | 42        |  |  |  |  |

TOTAL 131.20 0.00

#### NOTES

In accordance with Federal civil rights law and U.S. Department of Agriculture (USDA) civil rights regulations and policies, the USDA, its Agencies, offices, and employees, and institutions participating in or administering USDA programs are prohibited from discriminating based on race, color, national origin, religion, sex, gender identity (including gender expression), sexual orientation, disability, age, marital status, family/parental status, income derived from a public assistance program, political beliefs, or reprisal or retaliation for prior civil rights activity, in any program or activity conducted or funded by USDA (not all bases apply to all programs). Remedies and complaint filing deadlines vary by program or incident.

Persons with disabilities who require alternative means of communication for program information (e.g., Braille, large print, audiotape, American Sign Language, etc.) should contact the responsible Agency or USDA's TARGET Center at (202) 720-2600 (voice and TTY) or contact USDA through the Federal Relay Service at (800) 877-8339. Additionally, program information may be made available in languages other than English.

To file a program discrimination complaint, complete the USDA Program Discrimination Complaint Form, AD-3027, found online at <a href="http://www.ascr.usda.gov/complaint\_filing\_cust.html">http://www.ascr.usda.gov/complaint\_filing\_cust.html</a> and at any USDA office or write a letter addressed to USDA and provide in the letter all of the information requested in the form. To request a copy of the complaint form, call (866) 632-9992. Submit your completed form or letter to USDA by: (1) mail: U.S. Department of Agriculture Office of the Assistant Secretary for Civil Rights 1400 Independence Avenue, SW Washington, D.C. 20250-9410; (2) fax: (202) 690-7442; or (3) e-mail: program.intake@usda.gov. USDA is an equal opportunity provider, employer, and lender.

**SOUTH DAKOTA HUTCHINSON** 

Form: FSA-156EZ

See Page 3 for non-discriminatory Statements.



**FARM: 8179** 

9:06 AM CST Prepared: 1/9/24

Crop Year: 2024

**Abbreviated 156 Farm Record** 

**Operator Name** 

: DOUGLAS E ZEEB

**CRP Contract Number(s)** 

: 11809

Recon ID

**Transferred From** : None ARCPLC G/I/F Eligibility : Eligible

| Farm Land Data        |                       |               |          |        |         |      |           |                         |                     |
|-----------------------|-----------------------|---------------|----------|--------|---------|------|-----------|-------------------------|---------------------|
| Farmland              | Cropland              | DCP Cropland  | WBP      | EWP    | WRP     | GRP  | Sugarcane | Farm Status             | Number Of<br>Tracts |
| 234.68                | 126.53                | 126.53        | 0.00     | 0.00   | 0.00    | 0.00 | 0.0       | Active                  | 2                   |
| State<br>Conservation | Other<br>Conservation | Effective DCP | Cropland | Double | Cropped | CRP  | MPL       | DCP Ag.Rel.<br>Activity | SOD                 |
| 0.00                  | 0.00                  | 124.49        | 9        | 0.     | .00     | 2.04 | 0.00      | 0.00                    | 0.00                |

| Crop Election Choice |             |                     |  |  |  |  |
|----------------------|-------------|---------------------|--|--|--|--|
| ARC Individual       | ARC County  | Price Loss Coverage |  |  |  |  |
| None                 | CORN, SOYBN | None                |  |  |  |  |

| DCP Crop Data |            |                             |           |     |  |  |  |
|---------------|------------|-----------------------------|-----------|-----|--|--|--|
| Crop Name     | Base Acres | CCC-505 CRP Reduction Acres | PLC Yield | HIP |  |  |  |
| Corn          | 52.00      | 0.00                        | 137       | 0   |  |  |  |
| Soybeans      | 52.00      | 0.00                        | 36        | 0   |  |  |  |

**TOTAL** 

104.00

0.00

# NOTES

**Tract Number** 

: 3969

Description

: I6L/NNW;SWNW 4-98-57

**FSA Physical Location** 

: SOUTH DAKOTA/HUTCHINSON

**ANSI Physical Location** 

: SOUTH DAKOTA/HUTCHINSON

**BIA Unit Range Number** 

**HEL Status** 

: NHEL: No agricultural commodity planted on undetermined fields

**Wetland Status** 

: Tract does not contain a wetland

**WL Violations** 

: None

**Owners** 

ARLENE H BERTSCH ESTATE

**Other Producers** 

: None

Recon ID

: None

| Tract Land Data |          |              |      |      |      |      |           |  |
|-----------------|----------|--------------|------|------|------|------|-----------|--|
| Farm Land       | Cropland | DCP Cropland | WBP  | EWP  | WRP  | GRP  | Sugarcane |  |
| 115.93          | 14.19    | 14.19        | 0.00 | 0.00 | 0.00 | 0.00 | 0.0       |  |

**SOUTH DAKOTA** HUTCHINSON

**United States Department of Agriculture** Farm Service Agency

Form: FSA-156EZ

**FARM: 8179** 

Prepared: 1/9/24 9:06 AM CST

Crop Year: 2024

# **Abbreviated 156 Farm Record**

| <b>Tract</b> | 3969 | Continued |  |
|--------------|------|-----------|--|
|--------------|------|-----------|--|

| State<br>Conservation | Other<br>Conservation | Effective DCP Cropland | Double Cropped | CRP  | MPL  | DCP Ag. Rel Activity | SOD  |
|-----------------------|-----------------------|------------------------|----------------|------|------|----------------------|------|
| 0.00                  | 0.00                  | 14.19                  | 0.00           | 0.00 | 0.00 | 0.00                 | 0.00 |

| 1000 | - | A   |       | 4-4 |
|------|---|-----|-------|-----|
|      |   | Cro | 0 132 | 16  |

| Crop Name | Base Acres | CCC-505 CRP Reduction Acres | PLC Yield |
|-----------|------------|-----------------------------|-----------|
| Corn      | 6.11       | 0.00                        | 137       |
| Soybeans  | 6.11       | 0.00                        | 36        |

0.00 12.22 **TOTAL** 

#### NOTES

**Tract Number** : 41102

: F3L/ NNW; SWNW 30-100-58 Description : SOUTH DAKOTA/HUTCHINSON FSA Physical Location : SOUTH DAKOTA/HUTCHINSON **ANSI Physical Location** 

**BIA Unit Range Number** 

0.00

: NHEL: No agricultural commodity planted on undetermined fields **HEL Status** 

: Tract contains a wetland or farmed wetland **Wetland Status** 

**WL Violations** None

: ARLENE H BERTSCH ESTATE **Owners** 

0.00

: None **Other Producers** Recon ID : None

| Tract Land Data       |                       |                        |                |      |      |                      |           |  |
|-----------------------|-----------------------|------------------------|----------------|------|------|----------------------|-----------|--|
| Farm Land             | Cropland              | DCP Cropland           | WBP            | EWP  | WRP  | GRP                  | Sugarcane |  |
| 118.75                | 112.34                | 112.34                 | 0.00           | 0.00 | 0.00 | 0.00                 | 0.0       |  |
| State<br>Conservation | Other<br>Conservation | Effective DCP Cropland | Double Cropped | CRP  | MPL  | DCP Ag. Rel Activity | SOD       |  |
| 0.00                  | 0.00                  | 110.30                 | 0.00           | 2 04 | 0.00 | 0.00                 | 0.00      |  |

0.00

2.04

0.00

| DCP Crop Data |            |                             |           |  |  |  |  |
|---------------|------------|-----------------------------|-----------|--|--|--|--|
| Crop Name     | Base Acres | CCC-505 CRP Reduction Acres | PLC Yield |  |  |  |  |
| Corn          | 45.89      | 0.00                        | 137       |  |  |  |  |
| Soybeans      | 45.89      | 0.00                        | 36        |  |  |  |  |

0.00 91.78 **TOTAL** 

110.30

## NOTES

Arlene H Bertsch Estate,

Below is a copy of the invoice document of spraying of the Bertsch Pasture and listing of chemical used and paid in full by Doug Zeeb. Also is the bill for 10 acres of chisel plowing on the Kuhlman ground five miles West of Clayton.

CHS helicopter spraying of Bertsch pasture in October of 2023 = \$5,432.52

Chisel Plowing of Headlands of Kuhlman farm ground. 10 acres X \$20.00 per acre = \$200.00

Total amount due = \$5,632.52

Please remit to Doug Zeeb; 26757 431st Ave; Bridgewater SD 57319

Thank you -



CHS Bridgewater Agronomy 711 Sd Hwy 262 Bridgewater, SD 57319 (605) 729-2518

Bill To: 109544

Zeeb, Doug 26757 431st Ave

Bridgewater, SD 57319-6212

## INVOICE

Invoice ID: Invoice Date:

JB2-IE3017 10/31/2023

Payment Terms: Due Date:

JAN DEFER CN

01/20/2024

**Ship To:** 109544

Zeeb, Doug 26757 431st Ave

Bridgewater, SD 57319-6212

Invoice Description: Arlenes Pasture 173A

| talendo i dotale i  | INF                    |      |                               |                                    |                                   |                                    |
|---|------------------------|------|-------------------------------|------------------------------------|-----------------------------------|------------------------------------|
| Item Description SPRAYING-HELICOPTER ACRE                                     | Quantity<br>173.00     |      | Unit Price<br>14.0000         | <b>Sub Total</b> \$2,422.00        | Prepay                            | <b>Total</b> \$2,422.00            |
| DURACOR 250G CORTEVA<br>A)CUVANT 265G CHS INC<br>LO-VOL 4 2,4-D 2.5G TENKOZ I | 27.00<br>4.00<br>17.50 | gals | 83.6300<br>72.1900<br>26.5000 | \$2,258.01<br>\$288.76<br>\$463.75 |                                   | \$2,258.01<br>\$288.76<br>\$463.75 |
|   |                        |      |                               |                                    | SUBTOTAL<br>Total Tax<br>OUNT DUE | \$5,432.52<br>\$0.00<br>\$5,432.52 |

# Bertsch Farm Ground Expense Justin Zeeb

| \$1,500.00   |
|--|
| \$4,309.90   |
| \$262.50   |
| \$450.00   |
| \$840.00   |
| The state of the s |
| \$7,362.40   |
|  |

| 11/16/23 | 01/20/24 | 120485 | Grandmas N | JB2 | IE3200 | Grandmas N 75a split                          |                | E       | 1          |
|----------|----------|--------|------------|-----|--------|---|----------------|---------|------------|
|          |          |        |            |     |        | 1/6 fert to ariene<br>6-20-29.9-S=4.99-ZN=0.5 | 12510.000 LBS  | 0.000   |            |
|          |          |        |            |     |        | 12-40-0-10S-1ZN MESZ BULK MOSAIC              | 6255.000 LBS   | 0.348   | \$2,173.61 |
|          |          |        |            |     |        | 0-0-60 POTASH BULK                            | 6505.200 LBS   | 0.238   | \$1,544.99 |
|          |          |        |            |     |        | TRIVAR 250G CHS INC                           | 2.375 GALS     | 153.620 | \$364.80   |
|          |          | b)     |            |     |        | RENTAL-SPREADER                               | 75.000 ACRE    | 2.000   | \$150.00   |
|          |          |        |            |     |        | DELIVERY FERT DRY                             | 15300.000 EACH | 0.005   | \$76.50    |
|          |          |        |            |     |        | Invoice Total                                 |                | 1       | \$4,309.90 |

FUTURE DUE\*

# COMMITMENT FOR TITLE INSURANCE SCHEDULE A

Oplinger Abstract & Title, Inc. PO Box 133

Olivet, SD 57052-0133 Telephone: (605) 387-2335

Fax: (605) 387-2337

Office File No.: TI-4760

1. Effective Date: January 16, 2024, 8 AM

2. Policy or Policies to be issued:

A. (X)Owner's Policy(6/17/06) (X)Standard Coverage ()Extended Coverage

Amount: To Be Determined.

Proposed Insured: To Be Determined.

B. ()ALTA Loan Policy(6/17/06) ()Standard Coverage ()Extended Coverage

Amount:

Proposed Insured:

3. The estate or interest in the land described or referred to in this Commitment and covered herein is:

FEE SIMPLE

4. Title to the FEE SIMPLE estate or interest in said land is at the effective date hereof vested in:

An undivided 1/5 interest is vested in Arie D. Bertsch;

An undivided 1/5 interest is vested in Audrey J. Zeeb;

An undivided 1/5 interest is vested in Kenneth D. Bertsch;

An undivided 1/5 interest is vested in Marlys K. Huber;

An undivided 1/5 interest is vested in Julie A. McBee;

as tenants in common.

5. The land referred to in this Commitment is described as follows:

Government Lots 3 and 4 and the SW½NWfrl.½ (also described as the N½NWfrl.¼ and the SW¼NWfrl.¼) of Section 4, Township 98 North, Range 57 West  $5^{th}$  P.M.;

## AND

The S½NW¼ and the SW¼ of Section 33, Township 99 North, Range 57 West 5th P.M.;

#### AND

The NE½NWfrl.¼ and Government Lots 1 and 2 (also described as the NE¼NWfrl.¼ and the W½NWfrl.¼ of Section 30, Township 100 North, Range 58 West 5<sup>th</sup> P.M.,

ALL BEING IN Hutchinson County, South Dakota.

#### SCHEDULE A

Commitment – Stewart Title Guaranty Company 0042 ALTA Commitment (07/01/2021)

# **SCHEDULE B-SECTION 1**

Office File No.: TI-4760

Page 1

Schedule B of the policy or policies to be issued will contain exceptions to the following matters unless the same are disposed of to the satisfaction of the Company.

Defects, liens, encumbrances, adverse claims or other matters, if any, created, first appearing in the Public Records, or attaching subsequent to the effective date hereof but prior to the date the Proposed Insured acquires of record for value the estate or interest or mortgage thereon covered by this Commitment.

#### GENERAL EXCEPTIONS:

- 1. Rights or claims of parties in possession not shown by the Public Records.
- 2. Any encroachment, encumbrance, violation, variation, or adverse circumstance affecting the Title that would be disclosed by an accurate and complete land survey of the Land and not shown by the Public Records including, but not limited to, insufficient or impaired access or matters contradictory to any survey plat shown by the Public Records.
- 3. Easements, or claims of easements, not shown by the Public Records.
- 4. Any lien, or right to a lien, for services, labor, or material heretofore or hereafter furnished, imposed by law and not shown by the Public Records.
- 5. (a) Unpatented mining claims: (b)reservations or exceptions in patents or in Acts authorizing the issuance thereof; (c)water rights, claims or title to water, whether or not the matters excepted under(a),(b), or (c) are shown by the Public Records.
- 6. Taxes or special assessments which are not shown as existing liens by the records of any taxing authority that levies taxes or assessments on real property or by the Public Records. Proceedings by a public agency which may result in taxes or assessments, or notices of such proceedings, whether or not shown by the records of such agency or by the public records.

## C. SPECIAL EXCEPTIONS:

(See Schedule B-Section 2 beginning on next page)

SCHEDULE B-SECTION 1

Commitment – Stewart Title Guaranty Company

#### **SCHEDULE B-SECTION 2**

Office File No.: TI-4760

Page 1

# SPECIAL EXCEPTIONS:

# Government Lots 3 and 4 and the SW1/4NWfrl.1/4 of Section 4-98-57:

- 1. Real Estate Taxes for year 2023, due and payable in year 2024, in the amount of \$1,269.58. Parcel Identification Number is 098.57.04.2010.
- 2. Rights of the public in and to the statutory easement for section line road right-of-way.
- 3. Easement for the construction, operation, and maintenance of rural water system and rights incidental thereto as set forth in a document granted to B-Y WATER DISTRICT (no representation is made as to the present ownership of said easement) affecting the S½NW¼ and SW¼ of Section 33-99-57 and the N½NW¼ and SW¼NW¼ of Section 4-98-57, as recorded in Book E3 page 518 on April 1, 1986.
- 4. Perpetual Easement for the maintenance of a fence line and the irrigation system and rights incidental thereto as set forth in a document granted to Clinton C. Bauer and Darlene K. Bauer (no representation is made as to the present ownership of said easement) affecting the Southeast five acres of the SW<sup>1</sup>/<sub>4</sub>NW<sup>1</sup>/<sub>4</sub>-4-98-57, as recorded in Book E5 page 448 on September 1, 1989.

# The S½NW¼ and the SW¼ of Section 33-99-57:

- 1. Real Estate Taxes for year 2023, due and payable in year 2024, in the amount of \$5,041.98. Parcel Identification Number is 099.57.33.3000.
- 2. Rights of the public in and to the following described parcels of land used for road purposes:
  - -- The statutory easement for section line road right-of-way.
  - --Lot R-4 in the SW<sup>1</sup>/<sub>4</sub>NW<sup>1</sup>/<sub>4</sub>-33-99-57, as recorded in PC 1-#68(99-57) on April 20, 1966.
- 3. Easement for the construction, operation, and maintenance of a telephone line or system and rights incidental thereto as set forth in a document granted to GREAT PLAINS TELEPHONE COMPANY, INC. (no representation is made as to the present ownership of said easement) affecting the SW<sup>1</sup>/<sub>4</sub>-33-99-57, as recorded in Book M16 page 72 on March 23, 1976.
- 4. Easement for the construction, operation, and maintenance of a telephone line or system and rights incidental thereto as set forth in a document granted to BISON STATE TELEPHONE COMPANY (no representation is made as to the present ownership of said easement) affecting a strip of land 16.5 feet in width with its center line being 75 feet East of the West boundary line of the S½NW¼-33-99-57, as recorded in Book E2 page 113 on July 24, 1979.

(continued)

# SCHEDULE B-2 – SPECIAL EXCEPTION (continued)

- 5. Easements for the construction, operation, and maintenance of a rural water system and rights incidental thereto as set forth in documents granted to B-Y WATER DISTRICT (no representation is made as to the present ownership of said easements) as set forth in the following:
  - --Book E3 page 238 on March 3, 1986 affecting the S½NW¼ and SW¼ of Section 33-99-57.
  - --Book E3 page 518 on April 1, 1986 affecting the S½NW¼ and SW¼ of Section 33-99-57 and the N½NW¼ and SW¼NW¼ of Section 4-98-57.
- 6. Claims of vested drainage rights for the drainage of water and rights incidental thereto as set forth in the following recorded documents:
  - --from the SW¼-33-99-57 onto other parts of the SW¼-33-99-57, as recorded in Book D2 page 223 on May 18, 1992.
  - --from the SW¼-33-99-57 onto other parts of the SW¼-33-99-57, as recorded in Book D2 page 224 on May 18, 1992.

# The NE¼NWfrl.¼ and Government Lots 1 and 2 of Section 30-100-58

- 1. Real Estate Taxes for year 2023, due and payable in year 2024, in the following amounts:
  - --\$1,111.36 upon the NE¼NW¼ and Government Lot 1 of Section 30-100-58. Parcel Identification Number is 100.58.60.2010.
  - --\$658.50 upon Government Lot 2 of Section 30-100-58. Parcel Identification Number is 100.58.60.2030.
- 2. Claims of vested drainage rights for the drainage of water and rights incidental thereto as set forth in the following recorded documents:
  - --from the  $NW^{1}/_{4}$ -30-100-58 onto the  $SW^{1}/_{4}$ -19-100-58, as recorded in Book D2 page 225 on May 18, 1992.
  - --from the NW¼-30-100-58 onto other parts of the NW¼-30-100-58, as recorded in Book D2 page 226 on May 18, 1992.
  - --from the NW¼-30-100-58 onto other parts of the NW¼-30-100-58, as recorded in Book D2 page 227 on May 18, 1992.

---- End of Schedule B ----

This Commitment is not valid without Schedule B-Section 1

SCHEDULE B-SECTION 2 Commitment - Stewart Title Guaranty Company











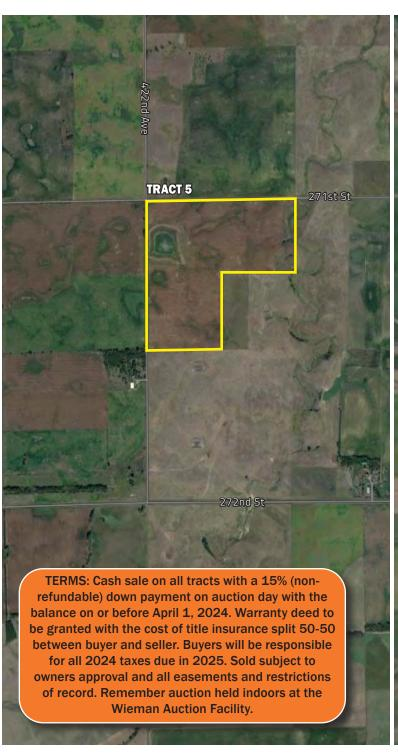




| Notes |  |  |  |  |  |  |  |  |
|-------|--|--|--|--|--|--|--|--|
|       |  |  |  |  |  |  |  |  |
|       |  |  |  |  |  |  |  |  |
|       |  |  |  |  |  |  |  |  |
|       |  |  |  |  |  |  |  |  |
|       |  |  |  |  |  |  |  |  |
|       |  |  |  |  |  |  |  |  |
|       |  |  |  |  |  |  |  |  |
|       |  |  |  |  |  |  |  |  |
|       |  |  |  |  |  |  |  |  |
|       |  |  |  |  |  |  |  |  |
|       |  |  |  |  |  |  |  |  |
|       |  |  |  |  |  |  |  |  |
|       |  |  |  |  |  |  |  |  |
|       |  |  |  |  |  |  |  |  |
|       |  |  |  |  |  |  |  |  |
|       |  |  |  |  |  |  |  |  |
|       |  |  |  |  |  |  |  |  |
|       |  |  |  |  |  |  |  |  |
|       |  |  |  |  |  |  |  |  |
|       |  |  |  |  |  |  |  |  |
|       |  |  |  |  |  |  |  |  |
|       |  |  |  |  |  |  |  |  |
|       |  |  |  |  |  |  |  |  |
|       |  |  |  |  |  |  |  |  |
|       |  |  |  |  |  |  |  |  |

# **488.73 ACRES**

# **HUTCHINSON COUNTY LAND**





AUCTION

"We Sell The Earth And Everything On It!"

800.251.3111 | Marion, SD | WiemanAuction.com Wieman Land & Auction Inc., 44628 SD HWY 44, Marion SD 57043